



Exceptional Maiden Diamond Assays, 34.17m @ 1.32% Li₂O

Red Dirt Metals Limited (ASX: RDT) ("Red Dirt" or the "Company") is pleased to provide an update on the first 3 diamond core assays received from its Mt Ida Lithium Gold Project. These results highlight the exceptional high grade and thickness of the Central Mt Ida Pegmatites and the potential for short term tonnage growth and accelerated pathway to production.

Highlights include;

<u>"Sister Sam" Pegmatite;</u>

- IDRCD171 intersected 34.17m @ 1.32% Li₂O from 332m
 including 12.43m @ 2.13% Li₂O from 334.5m
- IDRCD104, intersected 19.86m @ 1.77% Li₂O from 285.4m
 including 14.84m 2.06% Li₂O from 300.43m
- IDRCD173 intersected 13.49m @ 1.69% Li₂O from 251m
 including 6.85m @ 2.21 Li₂O from 257.74m

"Timoni" Pegmatite Intervals in Diamond pre-collars;

- IDRCD238 intersected 6m @ 1.81% Li₂O from 121m
- IDRCD239 intersected **5m @ 1.30% Li₂O** from 70m

<u>Gold Intervals;</u>

- IDRC207 intersected 4m @ 12.52g/t gold and 1.46%
 copper from 62m
- IDRC176 intersected 4m @ 3.87g/t gold from 62m

Drilling at the southern Sister Sam Pegmatite has again reported exceptional grades of Li₂O over significant thicknesses. The Sister Sam Pegmatite now has a down-plunge extent of in excess of 600m and the nearby Timoni Pegmatite nearing 500m. The Timoni Pegmatite has also reported shallow high grade Li₂O intervals within 55m from surface.

With a 3rd rig (Diamond) now having arrived at site, and further 2 rigs (1 Aircore and 1 RC) planned to arrive by the end of the May, the Company is advancing the resource drill-out and regional exploration programmes as quickly as practicable. Total programme meterage is now planned to exceed 60,000m by September this year.

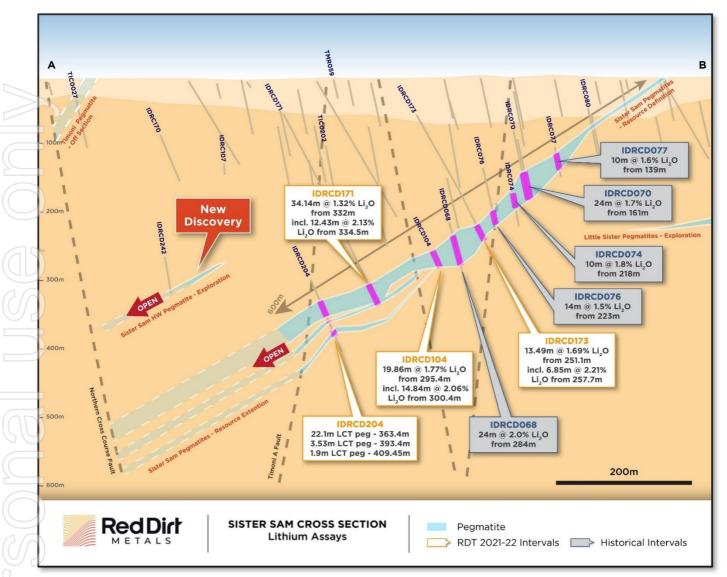


Figure 1; Section through Sister Sam pegmatite showing lithium grades reported to date with additional new intervals

After receiving very positive first round sighter testwork results (ASX release 4th May 2022), the collection of a 2.5 tonne representative metallurgical sample for the feasibility level metallurgical testwork programme is ongoing in conjunction with resource definition drilling targeted for completion by end of June 2022. Red Dirt is currently applying a 30th June cut-off date for the last drilling to be submitted for analysis and to be included into a maiden resource estimation.

The Company has an independent consulting group contracted to calculate and report the maiden resource estimate for the Sister Sam, Timoni and Sparrow pegmatites. In addition to the Lithium resource will be a review, re-calculation and report on an updated JORC 2012 resource of the existing gold-copper mineralisation at Mt Ida, as these resources are currently calculated under JORC 2004 and require updating for compliance purposes.

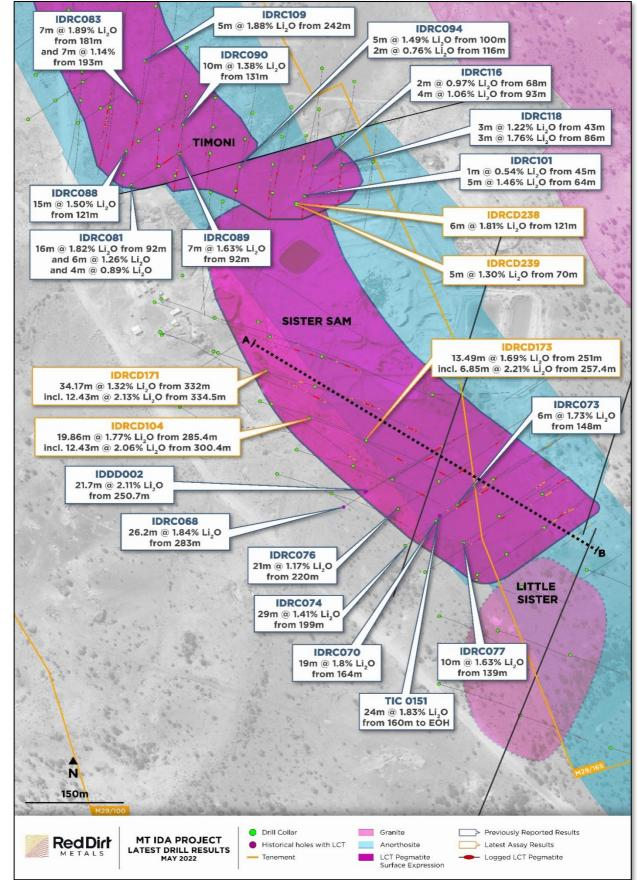


Figure 2; Updated plan view with existing pegmatite bodies modelled to data and latest drill results

Gold Mineralisation

The Company, although currently not focusing any of its exploration efforts on targeting gold mineralisation, continues to intersect gold lodes in previously undrilled portions of the Meteor, Timoni and Baldock lodes during ongoing exploration for lithium bearing pegmatites. Recently completed IDRC 207 intersected **4m @ 12.52g/t gold and 1.46% copper** from 62m downhole (approximately 50m below surface) in a fresh semi-massive, sulphide rich, quartz bearing lode.

The IDRC207 intercept has effectively extended the Meteor lode another 50m further to the northwest than its previously modelled limits and demonstrates the potential for additional high grade shoot hosted gold-copper mineralisation within the Baldock-Meteor gold field. RDT has commenced a full review of the existing gold mineralisation with a view to update a revised and JORC 2012 compliant resource estimate over all the Mt Ida gold and dol-copper lodes. RDT firmly believes that significant potential exists for further exploration success and a material increase in the existing gold endowment at Mt Ida and budgeted 14,800m of RC and Diamond drilling into the near-term evaluation of this mineralisation.

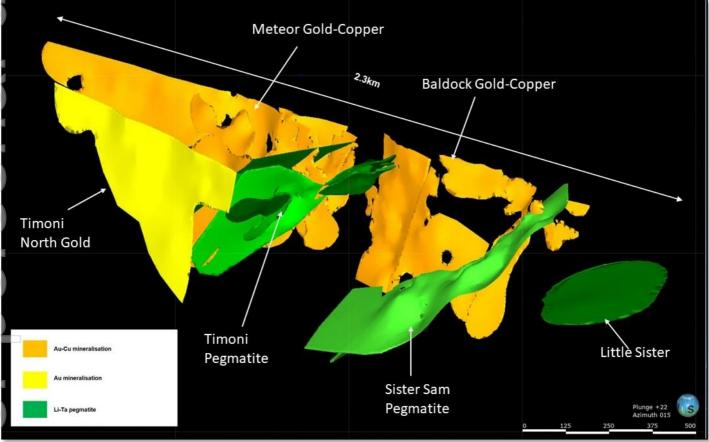


Figure 3; 3D image showing the spatial proximity of the Mt Ida pegmatite intrusives to known gold-copper lodes

Managing Director Matthew Boyes commented on updated Drill results from Mt Ida;

"These first diamond results have confirmed that the Sister Sam pegmatite grades and widths are continuing some 600m down plunge from the surface expression of the pegmatite, and show no signs of grade dropping off or significant variations in mineralogy across the intrusive.

"The presence of large widths of greater than 2% Li₂O contained within all the assayed holes demonstrates the high grades present within these pegmatites and the potential to add a significant amount of Lithium metal over a small vertical distance.

"I look forward to the next round of assays and to advancing with follow up Metallurgical testwork and the commencement of our maiden resource estimate."

Authorised for ASX lodgement by the Board.

Red Dirt Metals Limited Matthew Boyes Managing Director +61 8 6109 0104 info@reddirtmetals.com.au

Competent Persons Statement

Exploration information in this Announcement is based upon work undertaken by Mr Matthew Boyes who is a Fellow of the Australasian Institute of Mining and Metallurgy (AUSIMM). Mr Boyes has sufficient experience that is relevant to the style of mineralisation and type of deposit under consideration and to the activity which he is undertaking to qualify as a 'Competent Person' as defined in the 2012 Edition of the 'Australasian Code for Reporting of Exploration Results, Mineral Resources and Ore Reserves' (JORC Code). Mr Boyes is an employee of Red Dirt Metals Limited and consents to the inclusion in the report of the matters based on their information in the form and context in which it appears.

The information in this release that references previously reported exploration results is extracted from the Company's ASX market announcements released on the date noted in the body of the text where that reference appears, or above. The previous market announcements are available to view on the Company's website or on the ASX website (www. asx.com.au). The Company confirms that it is not aware of any new information or data that materially affects the information included in the original market announcements. The Company confirms that the form and context in which the Competent Person's findings are presented have not been materially modified from the original market announcements.

APPENDIX 1; Significant intervals for Li2O, Ta2O5 and gold

Hole ID		From	То	Width (m)	Li2O %	Ta2O5 ppm	Fe2O3 %	Au ppm	Cu%
IDRC145		151	152	1	2.03	482	0.85		
	and	169	172	3	1.69	608	0.69		
	and	182	184	2	0.57	372	0.79		
IDRC147		123	125	2	0.51	119	2.53		
	and	210	211	1				1.88	NS
	and	225	231	6	0.95	282	0.89		
IDRC148		83	86	3	1.04	497	0.57		
	and	94	97	3	0.99	209	1.22		
IDRC155		48	51	3				2.47	NS
IDRC157		47	48	1				0.85	NS
		93	96	3				0.67	NS
IDRC165		126	128	2				3.39	NS
IDRC167		162	166	4				1.4	NS
		171	173	2	1.41	443	0.6		
IDRC169		148	149	1				0.95	NS
IDRC170		64	65	1				1.11	NS
IDRC176		62	66	4				3.87	NS
	and	98	99	1				2.63	0.42
IDRC186		143	144	1				0.95	NS
IDRC207		62	66	4				12.52	1.46
IDRCD149		69	71	1				0.89	NS
IDRCD153		163	164	1	0.83	122	0.77		
IDRCD237		121	127	6	1.81	49	0.95		
IDRCD239		70	75	5	1.3	68	0.94		
Diamond Drilling									
IDRCD104		295.41	315.27	19.86	1.77	350	1.06		
IDRCD171		332.39	349.16	16.77	1.77	215	0.26		
	and	352	365.71	13.71	0.97	243	0.26		
IDRCD173		245	265.16	20.16	1.64	407	1.58		
Previous Release									
IDRC091		82	84	2				1.08	
IDRC092		62	64	2				2.71	
	and	86	87	1				4.99	
	and	156	157	1				1	
	and	175	176	1				1.52	
IDRC093	NSR								
IDRC094		82	83	1	0.75	183	1.95		
	and	89	90	1	1.06	134	1.93		

	and	93	94	1	0.55	127	2.06	
	and	100	105	5	1.49	348	0.93	
	and	116	118	2	0.76	477	1.06	
IDRC095	NSR							
IDRC096		52	54	2	0.7	229	1.35	
	and	73	75	2	0.99	425	1.12	
IDRC099		34	35	1				0.63
	and	56	59	3				3.39
	and	99	100	1				3.27
	and	103	105	2				1.71
IDRC101		45	46	1	0.54	179	1.82	
	and	59	61	2				1.05
	and	64	69	5	1.46	279	0.83	
IDRC103		157	158	1	0.8	155	0.77	
	and	170	173	3				11.37
IDRC105	NSR		-					
IDRC107	NSR							
IDRC109		121	122	1				0.52
	and	123	124	1				0.89
	and	242	247	5	1.88	68	0.71	
IDRC113		112	117	5				4.96
	and	128	129	1				0.57
	and	130	131	1				0.6
IDRC115		186	194	8	1.47	318	0.37	
IDRC116		36	40	4				1.92
	and	68	70	2	0.97	250	1.62	
	and	93	97	4	1.06	128	0.6	
IDRC117	NSR							
IDRC118		43	46	3	1.22	125	1.1	
		86	89	3	1.76	52	0.63	
IDRC119	NS							
IDRC120		78	79	1				2.32
15110120	and	139	14	1				1.38
IDRC121	Gilla	60	61	1				1.09
IDRC122		102	104	2				4.16
BILOTEE	and	139	140	1				9.48
	and	154	156	2				7.29
	and	171	177	6				1.92
IDRC123	GIIG	17	18	1	0.57	0.6	0.34	
	and	22	23	1	0.79	9	4.71	
IDRC124	NSR		20		0.77	,	1.7 1	
IDRC124		47	48	1			1	0.61
		52	53	1				0.6
IDRC131		77	80	3	1.02	250	0.63	0.0
	and	190	192	2	0.9	230	0.85	
IDRC133	unu	170	192	4	1.43	248	0.33	

IDRC137		51	57	6	1.82	241	0.72		
	and	65	68	3	1.21	224	1.27		
	and	201	202	1	1.05	314	0.77		
	and	206	207	1	1.26	299	0.96		
IDRC139		155	161	6	1.01	171	1.41		
IDRC143		5	6	1	0.6	446	2.54		
IDRC186		143	144	1				0.95	
IDRCD100	PC only	214	216	2	0.91	610	1.32		
	and	226	237	11	1.81	374	1.41		
IDRCD104	PC only	95	96	1				0.75	
	,								
		122	123	1				1.39	
	and	188	189	1				0.54	
	and	248	249	1				25.23	
IDRC070	Gilla	162	185	23	1.61	189	0.77	20120	
12110070		128	129	1	1101			1.08	
		112	116	4				1.1	
	and	146	148	2				2.86	
IDRC073	and	72	73	1				5.93	
IDICC070	and	149	155	6	1.75	176	1.28	0.70	
IDRC074	unu	198	228	30	1.38	253	2.16		
IDRC074		214	215	1	0.6	233	0.64		
IDICC075	and	214	213	1	0.0	<i>L1 L</i>	0.04	1.02	
		245	246	1				0.66	
	and				1 10	045	0.79	0.00	
IDRC076	and	226 250	247 252	21 2	1.18	245	0.78	0.96	
IDRC077	and	139	149	10	1.63	375	1.28	0.76	
					1.65	3/3	1.20	0.51	
IDRC078	ava al	167	168	1	0.40	105	1 1	0.51	
	and	200	201	1	2.48	195	1.1	1.//	
	and	110	112	2	1.00	2/0	0.40	1.66	
IDRC081		92	108	16	1.82	360	0.69		_
	and	119	125	6	1.26	166	0.61		_
	and	137	141	4	0.89	117	0.37		_
IDRC082	NSR				0.47	100	1.0		_
IDRC083		89	90	1	0.67	102	1.3		
	and	181	188	7	1.89	208	0.73		
	and	193	200	7	1.14	109	1.49		
IDRC084		32	40	8				0.91	
	and	59	61	2	1.03	318	0.43		
IDRC085		67	68	1	0.86	228	0.59		
IDRC086		113	115	2	1.78	408	1.32		
IDRC087	NSR								
IDRC088		121	136	15	1.5	175	0.78		
	and	149	150	1	1.53	203	0.84		
IDRC089		92	99	7	1.63	206	0.85		
IDRC090		131	141	10	1.38	81	0.81		

<u>APPENDIX 2; Drillhole collar locations for RDRT drilling completed 2021-2022 drilling</u> <u>campaigns</u>

HoleID	MGA_East	MGA_North	MGA_RL	Dip	MGA_Azi	Depth
IDRC069	253370	6778186	475	-60	55	280
IDRC070	253436	6778119	475	-60	55	220
IDRC071	253523	6778186	475	-60	55	200
IDRC072	253532	6778126	475	-60	55	200
IDRC073	253471	6778144	475	-60	55	200
IDRC074	253387	6778080	475	-60	55	250
IDRC075	253439	6778175	475	-60	55	252
IDRC076	253377	6778138	475	-60	55	270
IDRC077	253470	6778072	476	-60	55	162
IDRC078	253417	6778035	479	-60	55	228
IDRC079	253497	6778030	481	-60	55	180
IDRC080	253546	6778064	481	-60	55	138
IDRC081	252973	6778648	475	-60	55	186
IDRC082	253016	6778678	475	-60	55	220
IDRC083	252999	6778781	475	-70	185	220
IDRC084	253606	6778161	475	-60	55	102
IDRC085	253599	6778108	475	-60	55	90
IDRC086	252965	6778706	475	-70	185	138
IDRC087	252961	6778665	474	-70	185	100
IDRC088	253015	6778738	475	-70	185	168
IDRC089	253047	6778700	475	-70	185	148
IDRC090	253051	6778745	474	-70	185	180
IDRC091	253095	6778695	475	-70	185	162
IDRC092	253099	6778738	474	-70	185	120
IDRC093	253097	6778680	476	-70	185	132
IDRC094	253101	6778725	475	-70	185	162
IDRC095	253145	6778675	474	-70	185	228
IDRC096	253145	6778638	476	-60	185	88
IDRC097	253149	6778679	476	-60	185	118
IDRC098	253157	6778725	475	-60	185	160
IDRC099	253219	6778768	474	-60	185	214
IDRC101	253236	6778634	475	-60	185	82
IDRC103	253102	6778781	474	-60	185	203
IDRC105	253057	6778795	473	-60	185	185
IDRC107	253071	6778357	478	-90	0	162
IDRC109	253005	6778845	473	-65	185	269
IDRC110	253242	6778724	474	-60	185	179
IDRC111	253061	6778865	473	-60	185	294
IDRC112	253260	6778769	474	-60	185	203
IDRC113	253008	6778433	473	-78	60	138
IDRC114	253296	6778724	474	-62	185	178
IDRC115	252054	6780263	468	-60	0	209
IDRC116	253256	6778675	474	-60	195	118
IDRC117	251994	6780305	468	-60	0	202
	251774	(779/92	400	-60	195	110

IDRC118

253297

6778682

-50

185

118

474

IDRC119	252000	6780252	469	-60	0	100
IDRC120	253346	6778681	475	-50	185	160
IDRC121	252079	6780306	470	-60	310	178
IDRC122	253352	6778746	475	-50	185	196
IDRC123	252042	6780327	468	-55	0	180
IDRC124	253159	6778761	474	-70	185	180
IDRC125	252158	6780289	467	-55	0	202
IDRC126	251152	6781193	462	-60	0	160
IDRC127	252156	6780373	466	-60	0	118
IDRCD100	253305	6778206	475	-60	110	240
IDRCD102	253226	6778232	474	-60	110	250
IDRCD104	253243	6778278	474	-60	110	250
IDRCD106	253164	6778306	474	-60	110	250
IDRCD108	253084	6778335	475	-60	110	204
IDRC128	251136	6781270	464	-55	180	78
IDRC129	252154	6780370	475	-50	220	190
IDRC130	251148	6781325	462	-55	180	124
IDRC131	252062	6780454	465	-65	180	220
IDRC132	251060	6781345	462	-55	180	166
IDRC133	252058	6780389	465	-60	180	208
IDRC134	251152	6781310	462	-55	150	148
IDRC135	252042	6780332	468	-60	180	232
IDRC136	251152	6781310	462	-55	210	124
IDRC137	252014	6780413	468	-62	180	200
IDRC138	251106	6781302	464	-55	180	100
IDRC139	252100	6780412	468	-62	180	184
IDRC140	251106	6781270	464	-55	180	46
IDRC141	251958	6780489	464	-60	180	178
IDRC142	251135	6781235	464	-55	330	55
IDRC143	252161	6780372	468	-70	180	154
IDRC144	251143	6781240	464	-55	30	46
IDRC145	252946	6778776	472	-60	185	220
IDRC146	251158	6781202	464	-55	30	64
IDRC147	252950	6778824	471	-60	185	262
IDRC148	252011	6780458	468	-65	180	106
IDRC150	251958	6780389	465	-60	180	94
IDRC152	251958	6780439	465	-60	180	148
IDRC152	252059	6780554	465	-55	180	184
IDRC154	252892	6778747	477	-62	55	130
IDRC155	252072	6780295	465	-60	180	160
IDRC150	252857	6778782	478	-60	55	124
IDRC157	251203	6781246	4/8	-55	210	76
IDRC150	252926	6778770	403	-60	55	70
IDRC160	251061	6780975	479	-60	180	130
IDRC160	252898	6778811	477	-60	55	70
IDRC161	251229	6781289	478	-60 -55	210	124
IDRC162	253277	6778162	405	-60	110	292
IDRC164	251258	6781241	475	-55	210	94
IDRC164	252828	6778823	463	-60	55	136
IDRC166	251190	6781279	478	-55	210	94
	201170	0/012/7	404	-00	210	74

IDRC168 253137 6778526 474 -60 110 250 IDRC170 253079 6778534 477 -60 55 203 IDRC170 253079 6778536 475 -55 180 179 IDRC174 256991 6783564 447 -60 0 137 IDRC177 257483 678170 456 -55 335 94 IDRC177 257493 6781802 444 -55 180 131 IDRC182 257497 6781802 444 -55 180 144 IDRC183 258050 678102 444 -55 180 154 IDRC184 257650 6779596 458 -55 180 120 IDRC184 257650 6778278 474 -60 110 350 IDRC100 253026 6778278 474 -60 110 340.6 IDRC1010 253046 677830 472 <th>IDRC167</th> <th>252816</th> <th>6778753</th> <th>476</th> <th>-60</th> <th>55</th> <th>196</th>	IDRC167	252816	6778753	476	-60	55	196
IDRC169 252772 6778842 477 -60 55 203 IDRC170 233079 6778536 475 -55 180 179 IDRC174 256991 6783686 447 -60 0 137 IDRC174 257403 6781740 450 -55 335 94 IDRC177 257403 678170 456 -55 335 97 IDRC180 257487 6781808 453 -60 140 100 IDRC181 257457 6781802 444 -55 180 154 IDRC182 258050 6781702 448 -55 180 164 IDRC184 258050 6778964 456 -55 180 120 IDRC184 258050 677806 475 -60 110 296.54 IDRCD102 253305 677820 474 -60 110 340.6 IDRCD102 25304 6778376 472<							
IDRC170 253079 6778366 447 -60 0 89 IDRC174 258991 6733665 447 -60 0 137 IDRC176 257183 6781770 450 -55 335 94 IDRC177 257483 6781770 456 -55 335 97 IDRC180 257487 6781808 453 -60 140 100 IDRC181 25747 6781808 453 -60 140 64 IDRC182 258050 678102 446 -55 180 154 IDRC182 258050 678102 448 -55 180 120 IDRC182 257650 6779596 458 -55 180 120 IDRC184 258050 6778278 474 -60 110 246.54 IDRCD102 253243 6778278 474 -60 110 340.6 IDRCD104 253084 6778335 475 <td></td> <td></td> <td></td> <td></td> <td>-60</td> <td></td> <td></td>					-60		
IDRC174 256991 6783665 447 -60 0 89 IDRC176 257153 6783675 449 -60 0 137 IDRC177 257483 6781740 450 -55 335 94 IDRC179 257540 6781700 456 -55 335 97 IDRC181 257457 6781898 453 -60 140 100 IDRC181 257457 6781893 455 -60 140 64 IDRC182 258050 678102 448 -55 180 131 IDRC184 258050 678102 448 -55 180 120 IDRC184 258050 6778206 475 -60 110 250-65 IDRCD102 25324 6778278 474 -60 110 340.6 IDRCD104 253243 6778357 474 -60 110 340.6 IDRCD108 253046 6778378 472							
IDRC176 257153 6783675 449 -60 0 137 IDRC177 257483 6781740 450 -55 335 94 IDRC178 258050 6781770 456 -55 335 97 IDRC180 257487 6781808 453 -60 140 100 IDRC181 257457 6781802 446 -55 180 148 IDRC182 258050 678102 446 -55 180 154 IDRC184 258050 6779576 458 -55 180 120 IDRC184 258050 6778264 456 -55 180 120 IDRC184 257650 6778278 474 -60 110 340.6 IDRCD102 253243 6778278 474 -60 110 340.6 IDRCD104 25384 677830 472 -60 185 327.4 IDRCD14 25384 677870 474	IDRC174			447			
IDRC177 257483 6781740 450 -55 335 94 IDRC178 259050 6782002 447 -55 180 131 IDRC180 25748 678170 456 -55 335 97 IDRC180 25747 6781808 453 -60 140 64 IDRC181 257457 6781902 446 -55 180 1148 IDRC182 258050 6781702 448 -55 180 131 IDRC184 258050 6779464 456 -55 180 120 IDRC102 253226 6778204 474 -60 110 296.54 IDRCD104 253243 6778306 474 -60 110 340.6 IDRCD104 253243 6778306 472 -60 185 324 IDRCD104 253244 677837 474 -60 110 197 IDRCD147 253964 6778780 <td< td=""><td></td><td></td><td></td><td></td><td></td><td>-</td><td></td></td<>						-	
IDRC178 258050 6782002 447 -55 180 131 IDRC179 257540 6781770 456 -55 335 97 IDRC180 257487 6781808 453 -60 140 64 IDRC181 257457 6781802 4446 -55 180 148 IDRC181 258050 6782102 444 -55 180 131 IDRC184 258050 6782102 448 -55 180 120 IDRC184 258050 6779546 458 -55 180 120 IDRC104 253205 6778206 475 -60 110 340.6 IDRCD104 253243 6778278 474 -60 110 340.6 IDRCD104 253246 6778780 472 -60 185 324 IDRCD14 252896 677887 474 -60 110 360.4 IDRCD171 253176 677887						-	
IDRC179 257540 6781770 456 -55 335 97 IDRC180 257487 6781808 453 -60 140 100 IDRC181 257457 6781809 455 -60 140 64 IDRC182 258050 6781702 444 -55 180 1148 IDRC184 258050 6781702 444 -55 180 120 IDRC184 258050 6779546 458 -55 180 120 IDRC186 257550 6779264 456 -55 180 196 IDRCD102 253305 6778278 474 -60 110 340.6 IDRCD104 253143 6778335 475 -60 110 444.4 IDRCD105 253904 6778870 471 -60 185 337.34 IDRCD13 252900 6778870 471 -60 110 366.4 IDRCD171 253326 6778477							
IDRC180 257487 6781808 453 -60 140 100 IDRC181 257457 6781839 455 -60 140 64 IDRC182 258050 6781902 4446 -55 180 1141 IDRC183 258050 6781702 4448 -55 180 131 IDRC184 258050 6779546 458 -55 180 120 IDRC186 257650 6779646 456 -55 180 196 IDRCD100 253305 6778206 475 -60 110 340.6 IDRCD104 253243 677878 474 -60 110 340.6 IDRCD108 253084 677830 472 -60 185 232 IDRCD171 253176 6778780 472 -60 185 337.34 IDRCD171 253176 677837 474 -60 110 366.4 IDRCD171 25337 677837							
IDRC181 257457 6781839 455 -60 140 64 IDRC182 258050 6781902 444 -55 180 148 IDRC183 258050 6782102 444 -55 180 131 IDRC184 258050 6781702 448 -55 180 120 IDRC184 258050 6777964 458 -55 180 120 IDRC186 257650 6777964 456 -55 180 120 IDRCD100 253305 6778204 474 -60 110 340.6 IDRCD104 253243 6778278 474 -60 110 340.6 IDRCD104 253243 6778780 472 -60 185 324 IDRCD171 253164 677837 474 -60 110 405.4 IDRCD171 253176 677837 474 -60 110 366.4 IDRCD173 25324 677837							
IDRC182 258050 6781902 446 -55 180 148 IDRC183 258050 6781702 448 -55 180 131 IDRC184 258050 6779796 448 -55 180 131 IDRC186 257650 6779596 458 -55 180 120 IDRC186 257650 6778206 475 -60 110 296.54 IDRCD102 253224 6778278 474 -60 110 340.6 IDRCD104 253243 6778306 472 -60 110 341.4 IDRCD105 253084 677830 472 -60 185 232 IDRCD149 252896 6778780 471 -60 185 337.34 IDRCD151 252700 6778327 474 -60 110 366.4 IDRCD172 25324 6778378 475 -60 110 364.4 IDRCD175 253264 6778378<							
IDRC183 258050 6782102 449 -55 180 154 IDRC184 258050 6781702 448 -55 180 131 IDRC185 257650 6779546 458 -55 180 196 IDRC186 257650 6778206 475 -60 110 296.54 IDRCD100 253226 6778206 474 -60 110 340.6 IDRCD104 253243 6778278 474 -60 110 340.6 IDRCD106 253164 6778378 475 -60 110 197 IDRCD149 252896 6778780 472 -60 185 324 IDRCD171 253176 6778377 474 -60 110 405.4 IDRCD172 253254 6778377 474 -60 110 366.4 IDRCD172 253254 6778378 475 -60 110 368.3 IDRCD172 253254 677837							
IDRC184 258050 6781702 448 -55 180 131 IDRC185 257650 6779596 458 -55 180 120 IDRC186 257650 6779646 456 -55 180 120 IDRCD100 253305 6778206 475 -60 110 350 IDRCD104 253243 6778278 474 -60 110 340.6 IDRCD104 253243 6778278 474 -60 110 444.4 IDRCD104 253084 6778335 475 -60 185 232 IDRCD171 25376 6778370 471 -60 185 337.34 IDRCD172 253254 6778377 474 -60 110 405.4 IDRCD172 253332 6778278 474 -60 110 366.4 IDRCD172 253254 6778377 474 -60 110 365.4 IDRCD172 253264 677837				-			
IDRC185 257650 6779596 458 -55 180 120 IDRC186 257650 6778206 475 -60 110 296.54 IDRCD102 253226 6778278 474 -60 110 340.6 IDRCD104 253243 6778278 474 -60 110 340.6 IDRCD104 253243 6778278 472 -60 110 444.4 IDRCD104 253084 6778335 475 -60 110 197 IDRCD151 252900 6778278 472 -60 185 324 IDRCD153 252954 6778370 471 -60 110 405.4 IDRCD172 253254 6778327 474 -60 110 366.4 IDRCD173 25332 6778278 475 -60 110 365.4 IDRCD173 253324 6778378 475 -60 110 364.3 IDRCD173 253097 6							-
IDRC186 257650 6779646 456 -55 180 196 IDRCD100 253305 6778206 475 -60 110 296.54 IDRCD102 253226 6778232 474 -60 110 350 IDRCD104 253243 6778278 474 -60 110 444.4 IDRCD108 253164 6778335 475 -60 110 444.4 IDRCD149 252896 6778780 471 -60 185 322 IDRCD151 252900 6778828 472 -60 185 337.34 IDRCD171 253176 6778357 474 -60 110 405.4 IDRCD172 253254 6778378 475 -60 110 366.4 IDRCD172 253264 6778378 475 -60 110 398.3 IDRCD172 253264 6778378 475 -60 110 398.3 IDRCD175 253264 <t< td=""><td></td><td></td><td></td><td></td><td></td><td></td><td></td></t<>							
IDRCD100 253305 6778206 475 -60 110 296.54 IDRCD102 253226 6778232 474 -60 110 350 IDRCD104 253243 6778278 474 -60 110 340.6 IDRCD106 253164 6778306 474 -60 110 444.4 IDRCD108 253084 6778305 472 -60 185 232 IDRCD149 252896 6778780 472 -60 185 337.34 IDRCD151 252900 6778870 471 -60 185 337.34 IDRCD171 253176 6778357 474 -60 110 366.4 IDRCD172 253254 6778378 475 -60 110 369.3 IDRCD173 253264 6778385 475 -60 110 364.4 IDRCD202 253097 6778385 475 -60 110 365.4 IDRCD203 253116							
IDRCD102 253226 6778232 474 -60 110 350 IDRCD104 253243 6778278 474 -60 110 340.6 IDRCD106 253164 6778306 474 -60 110 444.4 IDRCD108 253084 6778305 475 -60 110 197 IDRCD149 252896 6778780 472 -60 185 324 IDRCD151 252900 6778828 472 -60 185 337.34 IDRCD171 253176 6778357 474 -60 110 405.4 IDRCD172 253254 677837 474 -60 110 366.4 IDRCD173 25332 677837 474 -60 110 398.3 IDRCD202 253097 6778385 475 -60 110 453.4 IDRCD203 253184 6778407 474 -60 110 454.4 IDRC188 6779497 2							
IDRCD104 253243 6778278 474 -60 110 340.6 IDRCD106 253164 6778306 474 -60 110 444.4 IDRCD108 253084 6778305 475 -60 110 197 IDRCD149 252896 6778780 472 -60 185 322 IDRCD151 252900 6778828 472 -60 185 337.34 IDRCD171 253176 6778357 474 -60 110 405.4 IDRCD172 253254 6778372 474 -60 110 366.4 IDRCD173 25332 6778247 476.618 -60 110 398.3 IDRCD202 253097 6778385 475 -60 110 16 IDRCD203 253184 6778379 475 -60 110 453.4 IDRC187 6779693 257648 452.22 -53.7 185.1 262 IDRC189 6779495							
IDRCD106 253164 6778306 474 -60 110 444.4 IDRCD108 253084 6778335 475 -60 110 197 IDRCD149 252896 6778780 472 -60 185 232 IDRCD151 252900 6778828 472 -60 185 337.34 IDRCD171 253176 6778357 474 -60 110 405.4 IDRCD172 253254 6778327 474 -60 110 366.4 IDRCD173 25332 6778247 476.618 -60 110 398.3 IDRCD175 253264 6778378 475 -60 110 398.3 IDRCD203 253184 6778371 475 -60 110 453.4 IDRCD204 253116 6778391 475 -60 110 441.4 IDRC187 6779493 257648 452.42 -53.7 185.1 262 IDRC190 6779493							
IDRCD1082530846778335475-60110197IDRCD1492528966778780472-60185232IDRCD1512529006778828472-60185324IDRCD1532529546778370471-60185337.34IDRCD1712531766778357474-60110405.4IDRCD1722532546778327474-60110366.4IDRCD1732533226778247476.618-60110296.1IDRCD1752532646778378475-60110398.3IDRCD2022530976778385475-60110453.4IDRCD2042531166778391475-60112441.4IDRC1876779693257648452.22-53.7185.1262IDRC1886779445257648453.85-55.02.2124IDRC1896779493257648453.68-54.81.8118IDRC1906779495257648453.81-54.3359.7154IDRC1926779490257920452.88-54.80.8100IDRC193677843825791457.47-54.5191.388IDRC1946778458257845458.49-54.7183.370IDRC1956778459257919458.12-54.81.8166IDRC1946778458257919458.12-54.8183.3 <td></td> <td></td> <td></td> <td></td> <td></td> <td></td> <td></td>							
IDRCD149 252896 6778780 472 -60 185 232 IDRCD151 252900 6778828 472 -60 185 324 IDRCD153 252954 6778870 471 -60 185 337.34 IDRCD171 253176 6778357 474 -60 110 405.4 IDRCD172 253254 6778327 474 -60 110 366.4 IDRCD173 253322 6778247 476.618 -60 110 398.3 IDRCD202 253097 6778385 475 -60 110 453.4 IDRCD203 253184 6778407 474 -60 110 453.4 IDRCD204 253116 6778407 474 -60 110 453.4 IDRC187 6779693 257648 452.22 -53.7 185.1 262 IDRC188 6779445 257648 453.48 -54.6 0.0 148 IDRC190 6779493 <td></td> <td></td> <td></td> <td></td> <td></td> <td></td> <td></td>							
IDRCD1512529006778828472-60185324IDRCD1532529546778870471-60185337.34IDRCD1712531766778357474-60110405.4IDRCD1722532546778327474-60110366.4IDRCD1732533326778247476.618-60110296.1IDRCD1752532646778378475-60110398.3IDRCD2022530976778385475-6011016IDRCD2032531846778407474-60110453.4IDRCD2042531166778391475-60112441.4IDRC1876779693257648452.22-53.7185.1262IDRC1886779497257652453.85-55.02.2124IDRC1906779495257648454.48-54.60.0148IDRC1906779495257698453.68-54.81.8118IDRC1916779493257746453.21-54.6353.8124IDRC1926778438257974452.78-54.80.8100IDRC1956778438257974452.78-54.80.8100IDRC1946778438257974457.47-54.5191.388IDRC1956778528257878458.49-54.7122.888IDRC1966778464257878458.49-54.7181.							
IDRCD1532529546778870471-60185337.34IDRCD1712531766778357474-60110405.4IDRCD1722532546778327474-60110366.4IDRCD1732533326778247476.618-60110296.1IDRCD1752532646778378475-60110398.3IDRCD2022530976778385475-6011016IDRCD2032531846778407474-60110453.4IDRCD2042531166778391475-60112441.4IDRC1876779493257648452.22-53.7185.1262IDRC1886779497257652453.85-55.02.2124IDRC1996779495257648454.48-54.60.0148IDRC1906779495257698453.68-54.81.8118IDRC1916779494257746453.21-54.6353.8124IDRC1926779493257794452.78-54.3359.7154IDRC1936778438257961457.47-54.5191.388IDRC1946778438257974457.47-54.5191.388IDRC1956778528257853458.49-54.7128.888IDRC1966778464257878458.49-54.7181.382IDRC1976778473257464452.92-54.8							
IDRCD1712531766778357474-60110405.4IDRCD1722532546778327474-60110366.4IDRCD1732533326778247476.618-60110296.1IDRCD1752532646778378475-60110398.3IDRCD2022530976778385475-6011016IDRCD2032531846778407474-60110453.4IDRCD2042531166778391475-60112441.4IDRC1876779693257648452.22-53.7185.1262IDRC1886779497257652453.85-55.02.2124IDRC1896779445257648454.48-54.60.0148IDRC1906779495257698453.68-54.81.8118IDRC1916779494257746453.21-54.6353.8124IDRC1926779493257920452.88-54.82.7178IDRC1936779490257920452.88-54.80.8100IDRC1956778523257974457.58-54.7128.3370IDRC1966778464257878458.49-54.7181.382IDRC1976778528257919458.12-54.8183.370IDRC1986778528257853458.83-54.6183.370IDRC1996779473257846452.92-54.8							
IDRCD1722532546778327474-60110366.4IDRCD1732533326778247476.618-60110296.1IDRCD1752532646778378475-60110398.3IDRCD2022530976778385475-6011016IDRCD2032531846778407474-60110453.4IDRCD2042531166778391475-60112441.4IDRC1876779693257648452.22-53.7185.1262IDRC1886779477257652453.85-55.02.2124IDRC1896779445257648454.48-54.60.0148IDRC1906779495257698453.68-54.81.8118IDRC1916779494257746453.21-54.6353.8124IDRC1926779493257794452.78-54.3359.7154IDRC1936779490257920452.88-54.80.8100IDRC1946778438257961457.58-54.80.8100IDRC1956778523257974457.47-54.5191.388IDRC1966778464257878458.49-54.722.888IDRC197677852825783458.83-54.6183.370IDRC1986778528257846452.92-54.81.8166IDRC2006781847257498458.83-54.6							
IDRCD1732533326778247476.618-60110296.1IDRCD1752532646778378475-60110398.3IDRCD2022530976778385475-6011016IDRCD2032531846778407474-60110453.4IDRCD2042531166778391475-60112441.4IDRC1876779693257648452.22-53.7185.1262IDRC1886779497257652453.85-55.02.2124IDRC1896779495257648454.48-54.60.0148IDRC1906779495257698453.68-54.81.8118IDRC1916779494257746453.21-54.6353.8124IDRC1926779493257794452.78-54.3359.7154IDRC1936779490257200452.88-54.80.8100IDRC194677843825761457.58-54.80.8100IDRC1956778523257974457.47-54.5191.388IDRC1966778464257878458.49-54.7181.370IDRC1976778528257498458.49-54.7181.3370IDRC1986778528257833458.83-54.6183.370IDRC199677947325746452.92-54.81.8166IDRC200678184725747449.84-59.2 </td <td></td> <td></td> <td></td> <td></td> <td></td> <td></td> <td></td>							
IDRCD1752532646778378475-60110398.3IDRCD2022530976778385475-6011016IDRCD2032531846778407474-60110453.4IDRCD2042531166778391475-60112441.4IDRC1876779693257648452.22-53.7185.1262IDRC1886779497257652453.85-55.02.2124IDRC1896779495257648454.48-54.60.0148IDRC1906779495257698453.68-54.81.8118IDRC1916779494257746453.21-54.6353.8124IDRC1926779493257794452.78-54.3359.7154IDRC1926779490257920452.88-54.82.7178IDRC194677843825761457.58-54.80.8100IDRC1956778523257974457.47-54.5191.388IDRC1966778464257878458.49-54.7181.382IDRC1976778528257533458.83-54.6183.370IDRC198677947325746452.92-54.81.8166IDRC199677947325747449.84-59.8156.070IDRC199677947325747449.84-59.2106.4148IDRC2016781867257547449.84-59.2 <td></td> <td></td> <td></td> <td></td> <td></td> <td></td> <td></td>							
IDRCD2022530976778385475-6011016IDRCD2032531846778407474-60110453.4IDRCD2042531166778391475-60112441.4IDRC1876779693257648452.22-53.7185.1262IDRC1886779497257652453.85-55.02.2124IDRC1896779495257648454.48-54.60.0148IDRC1906779495257698453.68-54.81.8118IDRC1916779494257746453.21-54.6353.8124IDRC1926779493257794452.78-54.3359.7154IDRC1936779490257920452.88-54.80.8100IDRC1946778438257961457.58-54.5191.388IDRC1956778523257974457.47-54.5191.388IDRC1966778464257878458.49-54.722.888IDRC1976778539257919458.12-54.6183.370IDRC1986778528257853458.83-54.6183.370IDRC1996779473257846452.92-54.81.8166IDRC2006781847257547449.84-59.8156.070IDRC2016781867257547449.84-59.2106.4148IDRC2066779549252621467.65-5							
IDRCD2032531846778407474-60110453.4IDRCD2042531166778391475-60112441.4IDRC1876779693257648452.22-53.7185.1262IDRC1886779497257652453.85-55.02.2124IDRC1896779445257648454.48-54.60.0148IDRC1906779495257698453.68-54.81.8118IDRC1916779494257746453.21-54.6353.8124IDRC1926779493257794452.78-54.3359.7154IDRC1936779490257920452.88-54.82.7178IDRC1946778438257961457.58-54.80.8100IDRC1956778523257974457.47-54.5191.388IDRC1966778464257878458.49-54.722.888IDRC1976778539257919458.12-54.7181.382IDRC1986778528257853458.83-54.6183.370IDRC1996779473257846452.92-54.81.8166IDRC2006781847257498451.84-59.8156.070IDRC2016781867257547449.84-54.2154.876IDRC2066779549252686468.07-59.2106.4148IDRC2076779578252621467.65<							
IDRCD2042531166778391475-60112441.4IDRC1876779693257648452.22-53.7185.1262IDRC1886779497257652453.85-55.02.2124IDRC1896779445257648454.48-54.60.0148IDRC1906779495257698453.68-54.81.8118IDRC1916779494257746453.21-54.6353.8124IDRC1926779493257794452.78-54.3359.7154IDRC1936779490257920452.88-54.82.7178IDRC1946778438257961457.58-54.80.8100IDRC19567784523257974457.47-54.5191.388IDRC1966778464257878458.49-54.722.888IDRC1976778528257919458.12-54.7181.382IDRC1986778528257853458.83-54.6183.370IDRC1996779473257846452.92-54.81.8166IDRC2006781847257498451.84-59.8156.070IDRC2016781867257547449.84-54.2154.876IDRC2066779549252686468.07-59.2106.4148IDRC2076779578252621467.65-58.4111.1154							
IDRC1876779693257648452.22-53.7185.1262IDRC1886779497257652453.85-55.02.2124IDRC1896779445257648454.48-54.60.0148IDRC1906779495257698453.68-54.81.8118IDRC1916779494257746453.21-54.6353.8124IDRC1926779493257794452.78-54.3359.7154IDRC1936779490257920452.88-54.82.7178IDRC1946778438257961457.58-54.80.8100IDRC1956778523257974457.47-54.5191.388IDRC1966778464257878458.49-54.722.888IDRC1976778528257919458.12-54.7181.382IDRC1986778528257853458.83-54.6183.370IDRC1996779473257846452.92-54.81.8166IDRC2006781847257498451.84-59.8156.070IDRC2016781867257547449.84-54.2154.876IDRC2066779549252686468.07-59.2106.4148IDRC2076779578252621467.65-58.4111.1154							
IDRC1886779497257652453.85-55.02.2124IDRC1896779445257648454.48-54.60.0148IDRC1906779495257698453.68-54.81.8118IDRC1916779494257746453.21-54.6353.8124IDRC1926779493257794452.78-54.3359.7154IDRC1936779490257920452.88-54.82.7178IDRC1946778438257961457.58-54.30.8100IDRC1956778523257974457.47-54.5191.388IDRC1966778464257878458.49-54.722.888IDRC1976778539257919458.12-54.7181.382IDRC1986778528257853458.83-54.6183.370IDRC1996779473257846452.92-54.81.8166IDRC2006781847257547449.84-59.8156.070IDRC2016781867257547449.84-54.2154.876IDRC2076779578252621467.65-58.4111.1154							
IDRC1896779445257648454.48-54.60.0148IDRC1906779495257698453.68-54.81.8118IDRC1916779494257746453.21-54.6353.8124IDRC1926779493257794452.78-54.3359.7154IDRC1936779490257920452.88-54.82.7178IDRC1946778438257961457.58-54.80.8100IDRC1956778523257974457.47-54.5191.388IDRC1966778464257878458.49-54.722.888IDRC1976778539257919458.12-54.7181.382IDRC1986778528257853458.83-54.6183.370IDRC1996779473257846452.92-54.81.8166IDRC2006781847257498451.84-59.8156.070IDRC2016781867257547449.84-54.2154.876IDRC2066779549252686468.07-59.2106.4148IDRC2076779578252621467.65-58.4111.1154							
IDRC1906779495257698453.68-54.81.8118IDRC1916779494257746453.21-54.6353.8124IDRC1926779493257794452.78-54.3359.7154IDRC1936779490257920452.88-54.82.7178IDRC1946778438257961457.58-54.80.8100IDRC1956778523257974457.47-54.5191.388IDRC1966778464257878458.49-54.722.888IDRC1976778539257919458.12-54.7181.382IDRC1986778528257853458.83-54.6183.370IDRC1996778473257846452.92-54.81.8166IDRC2006781847257498451.84-59.8156.070IDRC2016781867257547449.84-54.2154.876IDRC2066779549252686468.07-59.2106.4148IDRC2076779578252621467.65-58.4111.1154							
IDRC1916779494257746453.21-54.6353.8124IDRC1926779493257794452.78-54.3359.7154IDRC1936779490257920452.88-54.82.7178IDRC1946778438257961457.58-54.80.8100IDRC1956778523257974457.47-54.5191.388IDRC1966778464257878458.49-54.722.888IDRC1976778539257919458.12-54.7181.382IDRC1986778528257853458.83-54.6183.370IDRC1996779473257846452.92-54.81.8166IDRC2006781847257498451.84-59.8156.070IDRC2016781867257547449.84-54.2154.876IDRC2066779549252686468.07-59.2106.4148IDRC2076779578252621467.65-58.4111.1154							
IDRC1926779493257794452.78-54.3359.7154IDRC1936779490257920452.88-54.82.7178IDRC1946778438257961457.58-54.80.8100IDRC1956778523257974457.47-54.5191.388IDRC1966778464257878458.49-54.722.888IDRC1976778528257919458.12-54.7181.382IDRC1986778528257853458.83-54.6183.370IDRC1996779473257846452.92-54.81.8166IDRC2006781847257498451.84-59.8156.070IDRC2016781867257547449.84-54.2154.876IDRC2066779549252686468.07-59.2106.4148IDRC2076779578252621467.65-58.4111.1154							
IDRC1936779490257920452.88-54.82.7178IDRC1946778438257961457.58-54.80.8100IDRC1956778523257974457.47-54.5191.388IDRC1966778464257878458.49-54.722.888IDRC1976778539257919458.12-54.7181.382IDRC1986778528257853458.83-54.6183.370IDRC1996779473257846452.92-54.81.8166IDRC2006781847257498451.84-59.8156.070IDRC2016781867257547449.84-54.2154.876IDRC2076779578252621467.65-58.4111.1154							
IDRC1946778438257961457.58-54.80.8100IDRC1956778523257974457.47-54.5191.388IDRC1966778464257878458.49-54.722.888IDRC1976778539257919458.12-54.7181.382IDRC1986778528257853458.83-54.6183.370IDRC1996779473257846452.92-54.81.8166IDRC2006781847257498451.84-59.8156.070IDRC2016781867257547449.84-54.2154.876IDRC2066779549252686468.07-59.2106.4148IDRC2076779578252621467.65-58.4111.1154							
IDRC1956778523257974457.47-54.5191.388IDRC1966778464257878458.49-54.722.888IDRC1976778539257919458.12-54.7181.382IDRC1986778528257853458.83-54.6183.370IDRC1996779473257846452.92-54.81.8166IDRC2006781847257498451.84-59.8156.070IDRC2016781867257547449.84-54.2154.876IDRC2066779549252686468.07-59.2106.4148IDRC2076779578252621467.65-58.4111.1154							
IDRC1966778464257878458.49-54.722.888IDRC1976778539257919458.12-54.7181.382IDRC1986778528257853458.83-54.6183.370IDRC1996779473257846452.92-54.81.8166IDRC2006781847257498451.84-59.8156.070IDRC2016781867257547449.84-54.2154.876IDRC2066779549252686468.07-59.2106.4148IDRC2076779578252621467.65-58.4111.1154							
IDRC1976778539257919458.12-54.7181.382IDRC1986778528257853458.83-54.6183.370IDRC1996779473257846452.92-54.81.8166IDRC2006781847257498451.84-59.8156.070IDRC2016781867257547449.84-54.2154.876IDRC2066779549252686468.07-59.2106.4148IDRC2076779578252621467.65-58.4111.1154							
IDRC1986778528257853458.83-54.6183.370IDRC1996779473257846452.92-54.81.8166IDRC2006781847257498451.84-59.8156.070IDRC2016781867257547449.84-54.2154.876IDRC2066779549252686468.07-59.2106.4148IDRC2076779578252621467.65-58.4111.1154							
IDRC1996779473257846452.92-54.81.8166IDRC2006781847257498451.84-59.8156.070IDRC2016781867257547449.84-54.2154.876IDRC2066779549252686468.07-59.2106.4148IDRC2076779578252621467.65-58.4111.1154							
IDRC2006781847257498451.84-59.8156.070IDRC2016781867257547449.84-54.2154.876IDRC2066779549252686468.07-59.2106.4148IDRC2076779578252621467.65-58.4111.1154							
IDRC2016781867257547449.84-54.2154.876IDRC2066779549252686468.07-59.2106.4148IDRC2076779578252621467.65-58.4111.1154							
IDRC206 6779549 252686 468.07 -59.2 106.4 148 IDRC207 6779578 252621 467.65 -58.4 111.1 154							
IDRC207 6779578 252621 467.65 -58.4 111.1 154							
	IDRC207	6779607	252538	467.44	-59.5	112.3	134
IDRC200 6779607 232336 467.44 -59.3 112.3 146 IDRC209 6779621 252469 467.22 -59.2 109.2 148							

IDRC210	6779655	252399	467.29	-58.8	109.1	160
IDRC211	6779690	252314	467.42	-59.4	107.8	136
IDRC212	6779687	252608	470.00	-59.8	109.8	136
IDRC213	6779714	252533	470.00	-59.6	109.5	142
IDRC214	6779742	252458	470.00	-59.3	110.7	160
IDRC215	6779769	252383	470.00	-59.9	111.7	226
IDRC216	6779796	252307	470.00	-57.8	111.6	148
IDRC217	6779824	252232	470.00	-59.3	111.5	148
IDRC217	6779813	252555	470.00	-59.4	108.3	100
IDRC210	6779840	252480	470.00	-59.2	111.2	142
IDRC220	6779868	252405	470.00	-59.0	113.2	130
IDRC223	6779015	252999	470.00	-59.8	110.5	160
IDRC223	6779043	252924	470.00	-59.9	109.8	118
IDRC224	6779070	252849	470.00	-59.4	1107.8	118
						124
IDRC226	6779098	252774	470.00	-59.8	110.6	_
IDRC228	6779152	252624	470.00	-59.9	110.6	154
IDRC230	6779151	252911	470.00	-58.5	113.1	118
IDRC231	6779179	252835	470.00	-59.6	109.8	118
IDRC235	6778832	253267	473.00	-59.5	185.0	250
IDRC243	6777883	253743	474.00	-60.0	110.0	160
IDRC244	6777910	253640	474.00	-60.0	110.0	190
IDRC245	6777943	253531	473.00	-60.0	110.0	250
IDRCD168	6778523	253135	472.95	-60.1	109.1	551.4
IDRCD205	6778438	253099	474.27	-56.0	106.0	498.25
IDRCD221	6778414	253018	475.00	-54.8	108.8	504.8
IDRCD222	6778416	253016	475.00	-54.3	108.7	126.8
IDRCD232	6778918	252958	471.00	-59.2	184.5	344.9
IDRCD233	6778930	253013	470.00	-60.1	183.6	384.5
IDRCD234	6778300	253190	474.00	-56.7	108.0	244
IDRCD236	6778810	253303	473.00	-59.3	182.6	250
IDRCD237	6778838	253162	473.00	-63.7	183.2	238
IDRCD238	6778619	253223	475.00	-58.8	55.0	221
IDRCD239	6778616	253239	480.00	-59.5	89.4	136
IDRCD240	6778432	253169	472.00	-59.8	91.0	363.7
IDRCD241	6778720	252985	474.00	-58.8	55.8	202
IDRCD242	6778635	253087	468.00	-58.9	191.6	354.8
IDRC227	6779121	252697	471.03	-59.7	109.6	148
IDRC229	6779127	252962	470.02	-57.1	111.3	142
IDRC246	6777968	253441	476.24	-59.6	109.5	256
IDRD002	6778468	253018	474.00	-54.6	104.7	539.1
IDRD003	6778505	253050	474.00	-54.3	96.7	180
IDRD004	6778317	253430	473.00	-59.9	86.5	260
IDRD005	6778998	252966	473.00	-57.6	180.2	444
IDRD006	6779004	252883	473.00	-57.6	177.6	436
IDRD007	6778924	252877	473.00	-57.3	178.6	180
IDRD008	6779084	252892	474.00	-57.9	179.4	544
IDRD009	6779080	252970	474.00	-58.1	180.7	192
IDRD010	6779013	253046	473.00	-57.6	181.2	252
IDRD010	6778930	252783	474.00	-60.2	179.7	426
IDRD012	6779012	252790	474.00	-60.5	178.5	575
	0,,,012	202110	17 1.00	00.0	170.0	0,0

IDRD013	6778662	253039	474.00	-70.2	184.5	96
IDRD014	6778636	253093	476.00	-71.5	185.0	120
IDRD015	6778463	253008	473.37	-69.9	107.9	96
IDRD016	6778192	253194	475.00	-60.1	108.9	310
IDRD017	6778014	253566	472.00	-59.2	109.9	149
IDRD018	6778025	253497	474.00	-58.0	109.6	119
IDRD019	6778267	253129	475.00	-64.2	94.1	252
IDRD020	6778298	253046	475.00	-55.7	122.2	132
IDEX001	6778041	253664	475.31	-59.5	109.8	218
IDEX002	6777713	253842	476.87	-59.7	110.6	202
IDEX003	6777761	253701	477.14	-59.4	108.0	250
IDEX004	6777812	253563	477.82	-60.0	109.0	226
IDEX005	6777861	253440	477.55	-59.7	107.0	232

Rock Chip Sampling

Sample ID	MGA East	MGA North	RL (est)	LiO2_pct	Ta2O5_ppm	Tenement ID
R0001	253658	6778123	470.0	1.1	279.6	M29/165
R0002	252038	6780328	470.0	1.1	691.1	M29/002
R0003	251155	6781238	470.0	0.4	381.0	M29/165
R0004	254336	6778439	470.0	0.0	<1	M29/165
R0005	253669	6778135	470.0	0.0	631.3	M29/165
R0006	253666	6778157	470.0	0.1	343.1	M29/165
R0007	253662	6778133	470.0	2.6	492.1	M29/165
R0008	253663	6778128	470.0	0.6	323.6	M29/165
R0009	252188	6780352	470.0	0.0	1.2	M29/002

JORC Code, 2012 Edition – Table 1

Section 1 Sampling Techniques and Data

Criteria	Commentary
Sampling techniques	 Red Dirt Metals Sampling activities have included reverse circulation (RC) and diamond (DD) drilling, and rock chip sampling at the Mt Ida project. Core sampling of one historic drillhole has also been carried out, with assaying, petrological and XRD analysis completed RC are samples collected from a static cone splitter mounted directly below the cyclone on the rig DD core has not yet been processed Historic Data Limited historical data has been supplied, historic sampling referenced has been carried out by Hammill Resources, International Goldfields, La Mancha Resources, Eastern Goldfields and Ora Banda Mining, and has included rock chip sampling, and RC, DD and rotary air blast (RAB) drilling Sampling of historic RC has been carried out via riffle split for 1m sampling, and scoop or spear sampling for 4m composites, historic RAB drilling was sampled via spear into 4m composites Historic core has been cut and sampled to geological intervals
Drilling techniques	 These methods of sampling are considered to be appropriate for this style of exploration Red Dirt Metals Drilling is being carried out by Orlando Drilling, RC drilling is utilising an
	 Explorac 220RC rig with a 143 mm face sampling hammer bit and DD drilling is carried out by a truck mounted Sandvik DE820 and a KWL 1500 and is HQ2 and NQ2 diameter Diamond tails average 200m depth Historic Data Historic drilling has been completed by various companies including Kennedy Drilling, Wallis Drilling, Ausdrill and unnamed contractors utilising purpose-built RAB, RC and DD rigs as well as combination rigs Historic DD drilling was NQ sized core It is assumed industry standard drilling methods and equipment were utilised for all historic drilling
Drill sample recovery	 Red Dirt Metals Sample condition is recorded for every RC drill metre including noting the presence of water or minimal sample return, inspections of rigs is carried out daily Recovery on diamond core is recorded by measuring the core meter by meter Historic Data Limited sample recovery and condition information has been supplied
Logging	or found Red Dirt Metals Quantitative and qualitative geological logging of drillholes adheres to company policy and includes lithology, mineralogy, alteration, veining and weathering Diamond core logging records lithology, mineralogy, alteration, weathering, veining, RQD, SG and structural data is recorded All chip trays and drill core are photographed in full Historic Data A complete quantitative and qualitative logging suite was supplied for

Criteria	Commentary
Sub-sampling techniques and sample preparation	 historic drilling including lithology, alteration, mineralogy, veining, weathering It is unknown if all historic core was oriented, limited geotechnical logging has been supplied No historic core or chip photography has been supplied Logging is of a level suitable to support Mineral resource estimates and subsequent mining studies Red Dirt Metals DD sampling is undertaken by lithology/alteration domain to a maximum of 1.1m and a minimum of 0.3m. Core is cut in half with one
	 half sent to the lab and one half retained in the core tray. RC samples are collected from a static cone splitter mounted directly below the cyclone on the rig, sample weights are kept under 3kg to ensure total inclusion at the pulverisation stage Occasional wet samples are encountered, extra cleaning of the splitter is carried out afterward Chip samples have been analysed for Li suite elements via ICPMS, and for Au by 50g fire assay by Nagrom, NAL and ALS. Historic core sampled by Red Dirt Metals was collected for ICPMS analysis via selection from NQ half and quarter core, and submitted to Nagrom Samples analysed by Nagrom, NAL and ALS were dried, crushed and pulverised to 80% passing 75 microns before undergoing a selected peroxide fusion digest or 4 acid digest with ICPMS finish or fire assay with ICPMS finish Semi-Quantitative XRD analysis was carried out by Microanalysis Australia using a representative sub-sample that was lightly ground such that 90% was passing 20 µm to eliminate preferred orientation RC duplicate field samples were carried out at a rate of 1:20 and were sampled directly from the splitter on the rig. These are submitted for the same assay process as the primary samples and the laboratory are unaware of such submissions Historic Data Historic Au analysis techniques generally included crushing, splitting if required, and pulverisation, with aqua regia or fire assay with AAS finish used to determine concentration
Quality of assay data and laboratory tests	 Red Dirt Metals Samples have been analysed by external laboratories utilising industry standard methods The assay methods utilised by Nagrom, NAL and ALS for RC chip, rock chip and core sampling allow for total dissolution of the sample where required Standards and blanks are inserted at a rate of 1 in 20 in RC and DD sampling, All QAQC analyses were within tolerance No QAQC samples were submitted with rock chip analysis No standards were used by Red Dirt Metals in the historic core ICP analysis or XRD quantification process. Internal duplicate and repeat analyses were carried out as part of the assay process by Nagrom, NAL

Criteria	Commentary
	 and ALS, as well as internal standard analysis. A standard mica phase was used for the XRD analysis. It is possible that a lithium bearing mica such as lepidolite is present. A subsequent analysis technique would be required for confirmation Historic Data
	 All historic samples are assumed to have been prepared and assayed by industry standard techniques and methods Limited historic QAQC data has been supplied, industry standard best practice is assumed
Verification of	Red Dirt Metals
sampling and assaying	 Significant intercepts have been verified No specific twinned holes have been completed, but drilling has verified historic drilling intervals Primary data is collected via excel templates and third-party logging software with inbuilt validation functions, the data is forwarded to the Database administrator for entry into a secure SQL database. Historic data was supplied in various formats and has been validated as much
	 as practicable No adjustments to assay data have been made other than conversion from Li to Li2O and Ta to Ta2O5 Historic Data Data entry, verification and storage protocols remain unknown for
	historic operators
Location of data points	 Red Dirt Metals MGA94 zone 51 grid coordinate system is used Current drilling collars have been pegged using a handheld GPS unit, all collars will be surveyed upon program completion by an independent third party Downhole surveys are completed by the drilling contractors using a true north seeking gyro instrument Topography has been surveyed by recent operators. Collar elevations are consistent with surrounding holes and the natural surface elevation Historic Data Historic collars are recorded as being picked up by DGPS, GPS or unknown methods and utilised the MGA94 zone 51 coordinate system Historic downhole surveys were completed by north seeking gyro, Eastman single shot and multi shot downhole camera
Data spacing and distribution	 Drill hole spacing is variable throughout the programme Spacing is considered appropriate for this style of exploration and resource development drilling Sample composting has not been applied
Orientation of data in relation to geological structure	 Drill holes are orientated perpendicular to the regional trend of the mineralisation previously drilled at the project; drill hole orientation is not considered to have introduced any bias to sampling techniques utilised
Sample security	 Red Dirt Metals Samples are prepared onsite under supervision of Red Dirt Metals staff and transported by a third party directly to the laboratory. Historic Data Sample security measures are unknown
Audits or reviews	 Internal audits are routinely carried out on significant intercepts.

Section 2; Reporting of Exploration Results

Criteria	Commentary
Mineral tenement and land tenure status	 Drilling and sampling activities have been carried on M29/2, M29/165 and E29/640 The tenements are in good standing There are no heritage issues
Exploration done by other parties	 The area has a long history of gold and base metals exploration and mining, with gold being discovered in the district in the 1890s. Numerous generations of exploration have been completed including activities such as drilling, geophysics and geochemical sampling Targeted Li assaying was first carried out in the early 2000s by La Mancha Resources and more recently, lithium assays were completed by Ora Banda Mining
Geology	 The Mt Ida project is located within the Eastern Goldfields region of Western Australia within the Mt Ida/Ularring greenstone belt Locally the Kurrajong Antiform dominates the regional structure at Mount Ida, a south-southeast trending, tight isoclinal fold that plunges at a low angle to the south. The Antiform is comprised of a layered greenstone sequence of mafic and ultramafic rocks. Late stage granitoids and pegmatites intrude the sequence.
Drill hole Information	 A list of the drill hole coordinates, orientations and metrics are provided as an appended table
Data aggregation methods	No metal equivalents are used
Relationship between mineralisation widths and intercept lengths	• The geometry of the Li mineralisation is currently unknown although preliminary interpretation suggests the pegmatite intrusive sills and bodies are orientated sub-parallel to the Mt Ida Granitic intrusion and the northwest trending amphibolite mafic units which bound the western and eastern limbs of the intrusive
Diagrams	 Figures have been included in the announcement
Balanced reporting	 It is not practical to report all historical exploration results from the Mount Ida Project. Relevant collars and details are contained within the body of the announcement
Other substantive exploration data	None completed at this time
Further work	 Drilling is continuing at Mt Ida with a 60,000m programme consisting of a mix of RC and diamond drilling underway Aircore and geochemical drilling will also be commenced along strike from the Mt Ida central area with the objective of targeting the pegmatite outcrops located in the mafic sequence sitting to the west of the Mt Ida granitic complex